

FIRST FLOOR PLAN





ART BUILDING

WASHBURN
UNIVERSITY

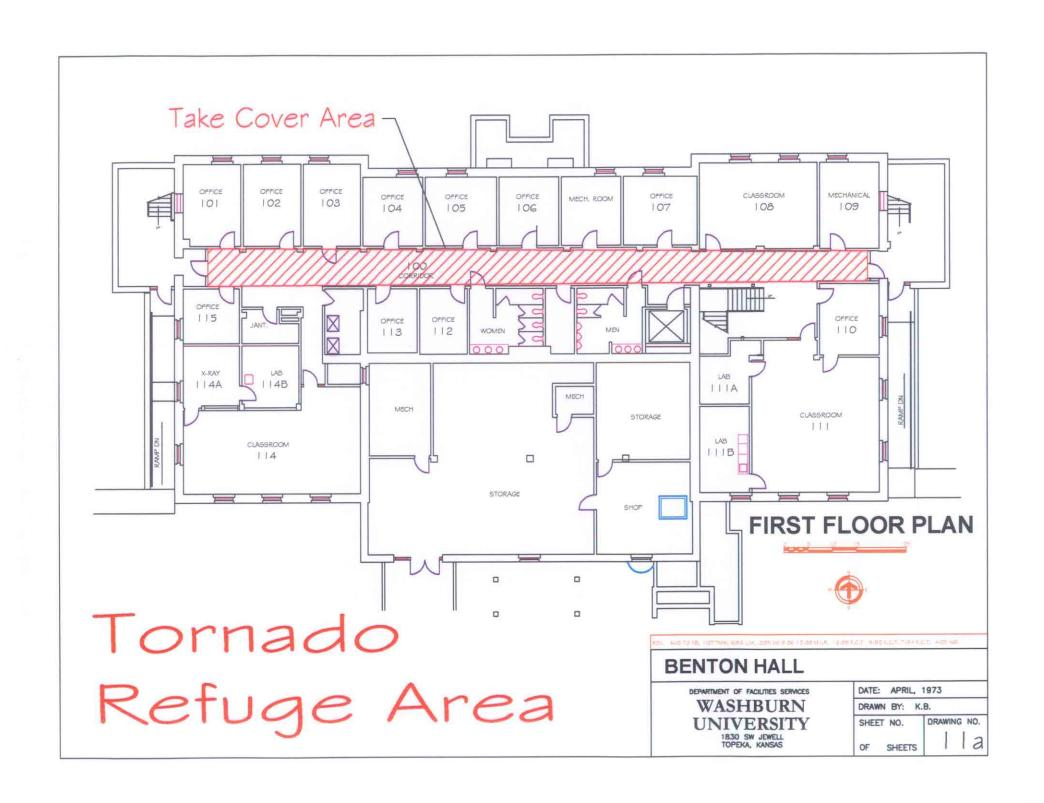
DATE: JUNE, 2004

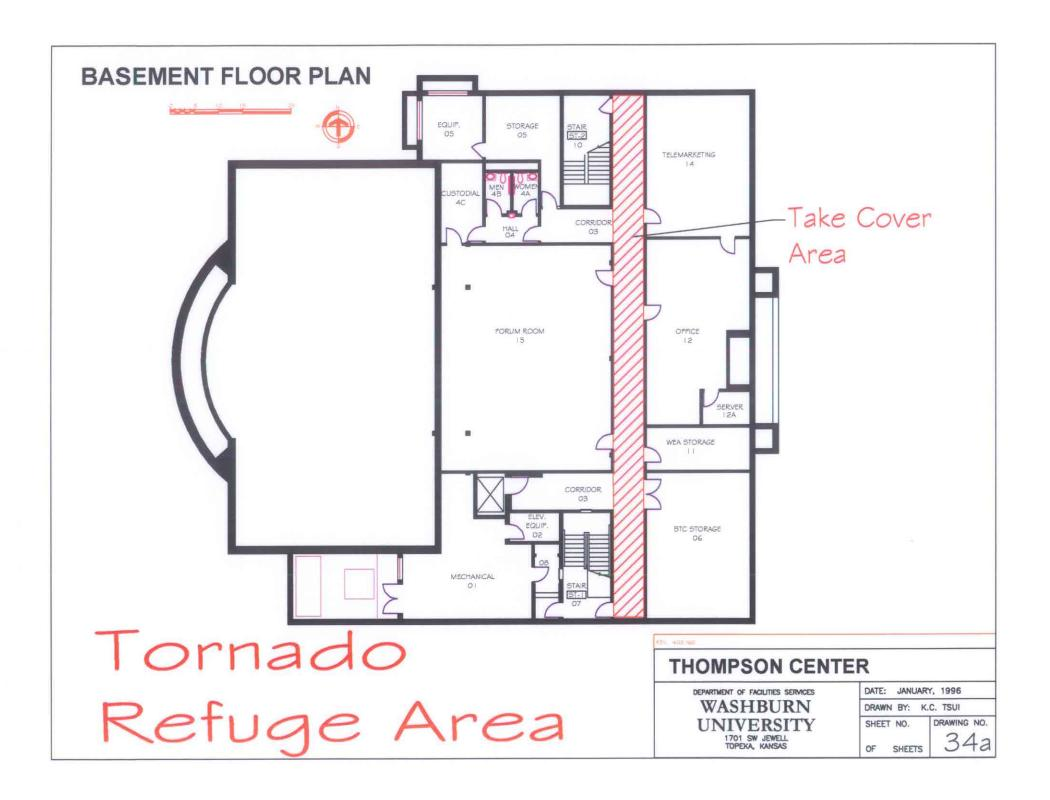
DRAWN BY: NJG

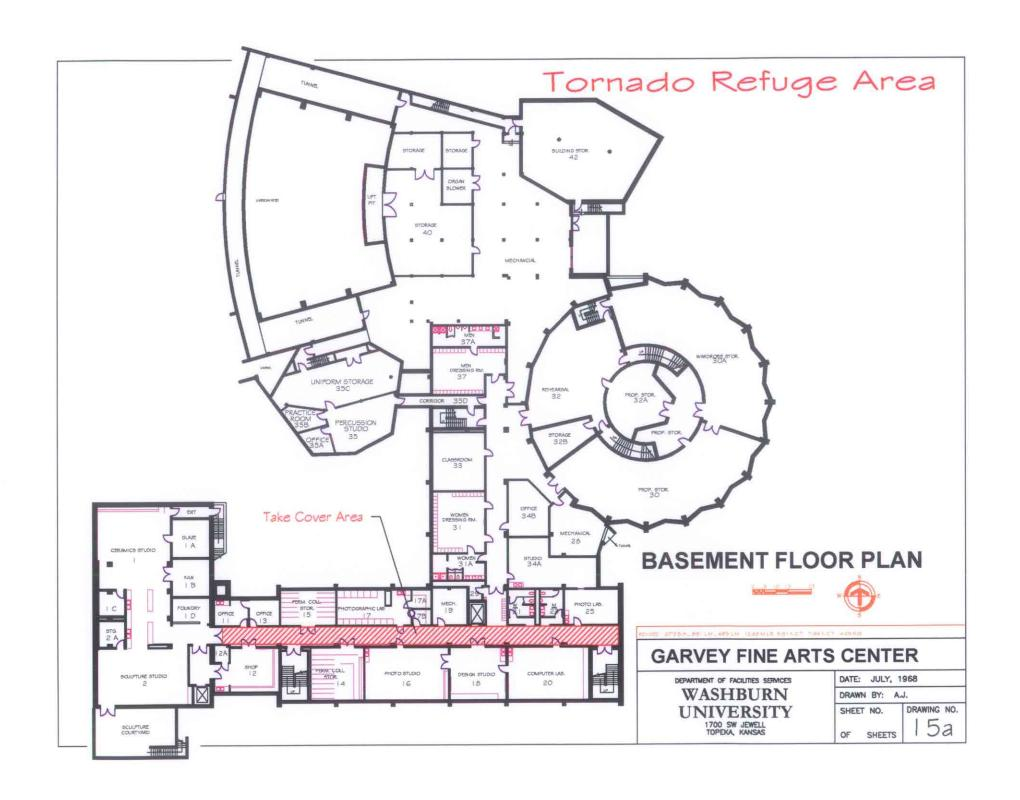
SHEET NO. DRAWING NO.

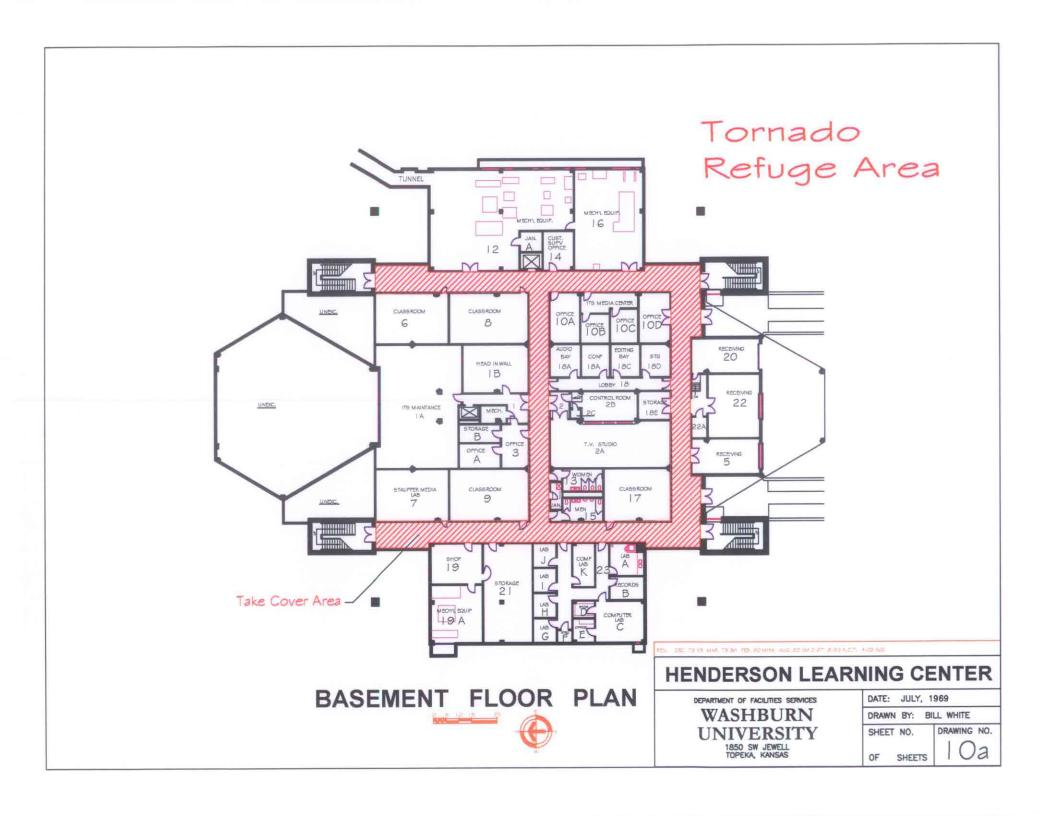
OF SHEETS

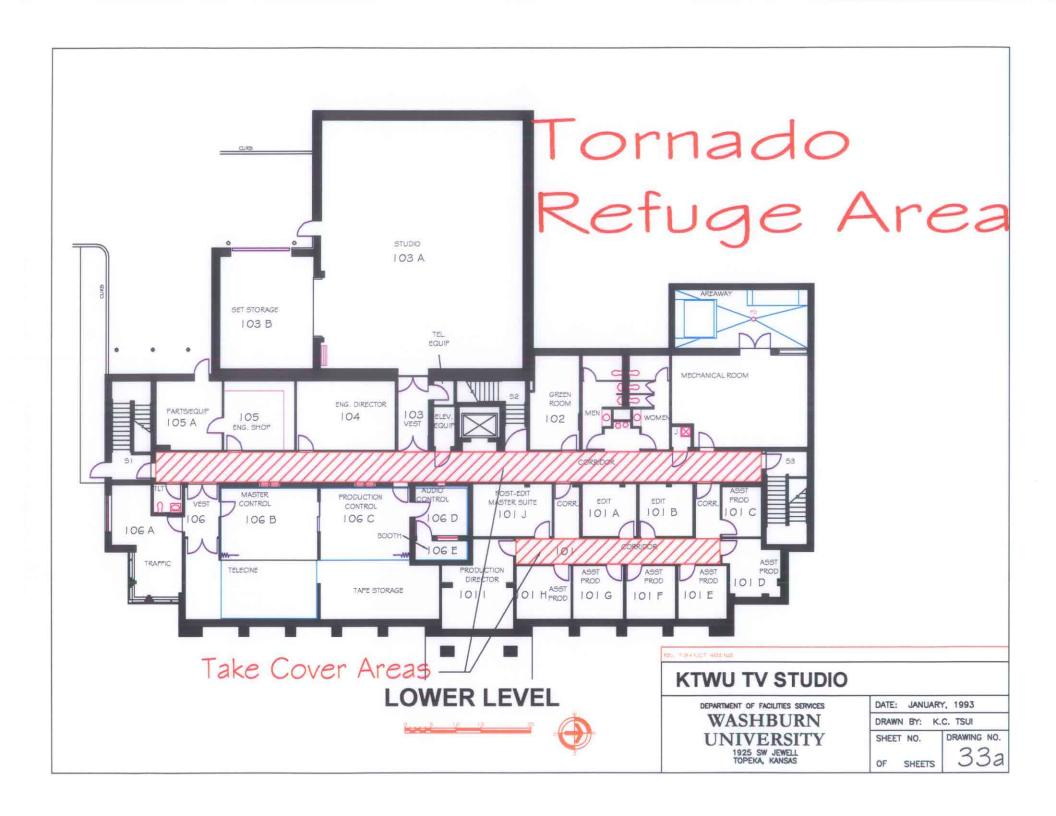
38a

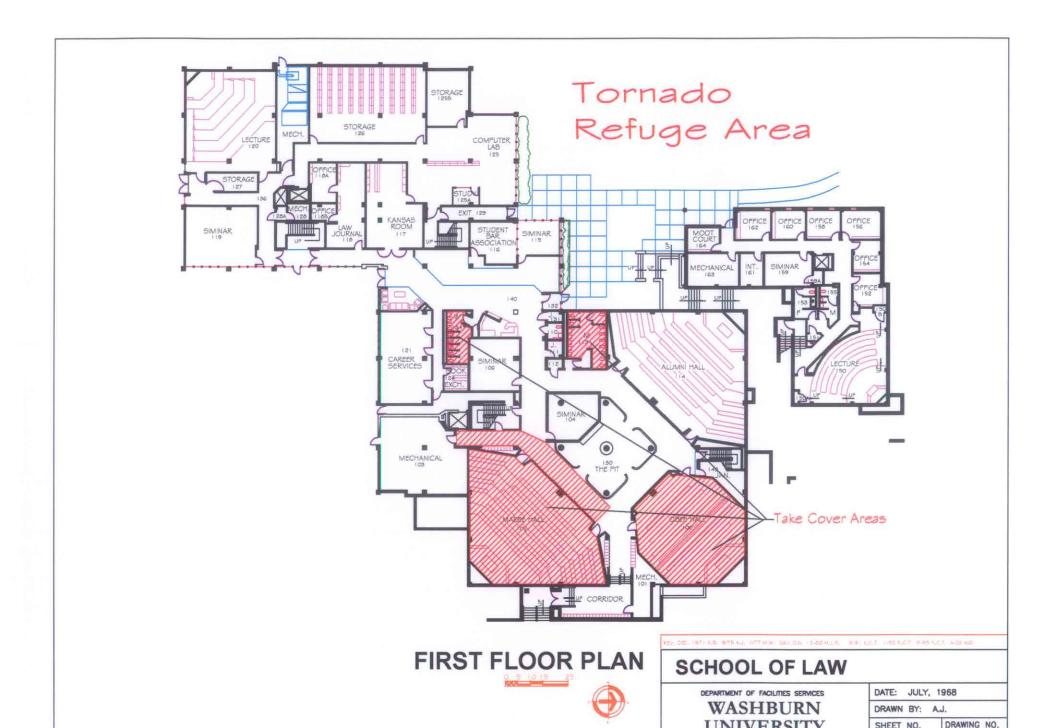










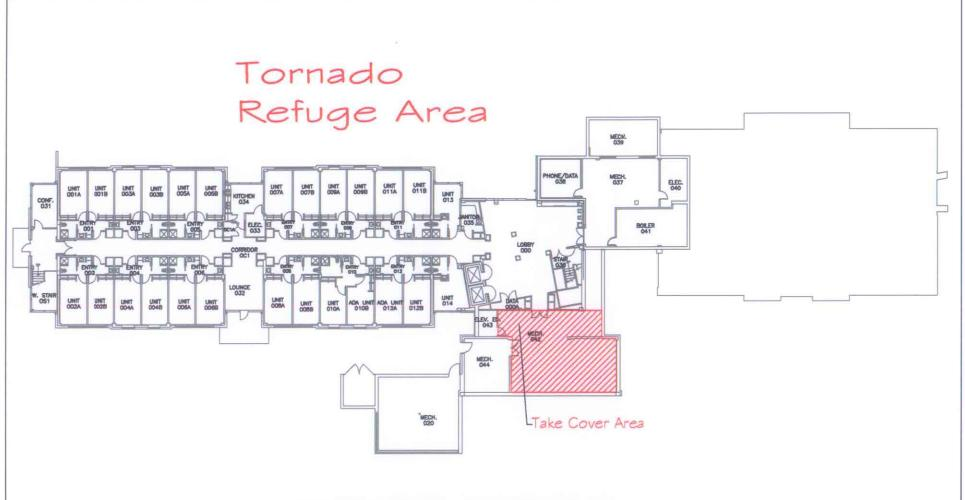


SHEET NO.

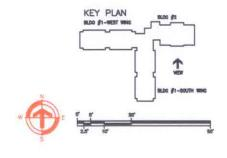
OF SHEETS

8a

1811/1801 SW PLASS TOPEKA, KANSAS



LOWER LEVEL FLOOR PLAN



LIVING LEARNING CENTER

DEPARTMENT OF FACILITIES SERVICES WASHBURN

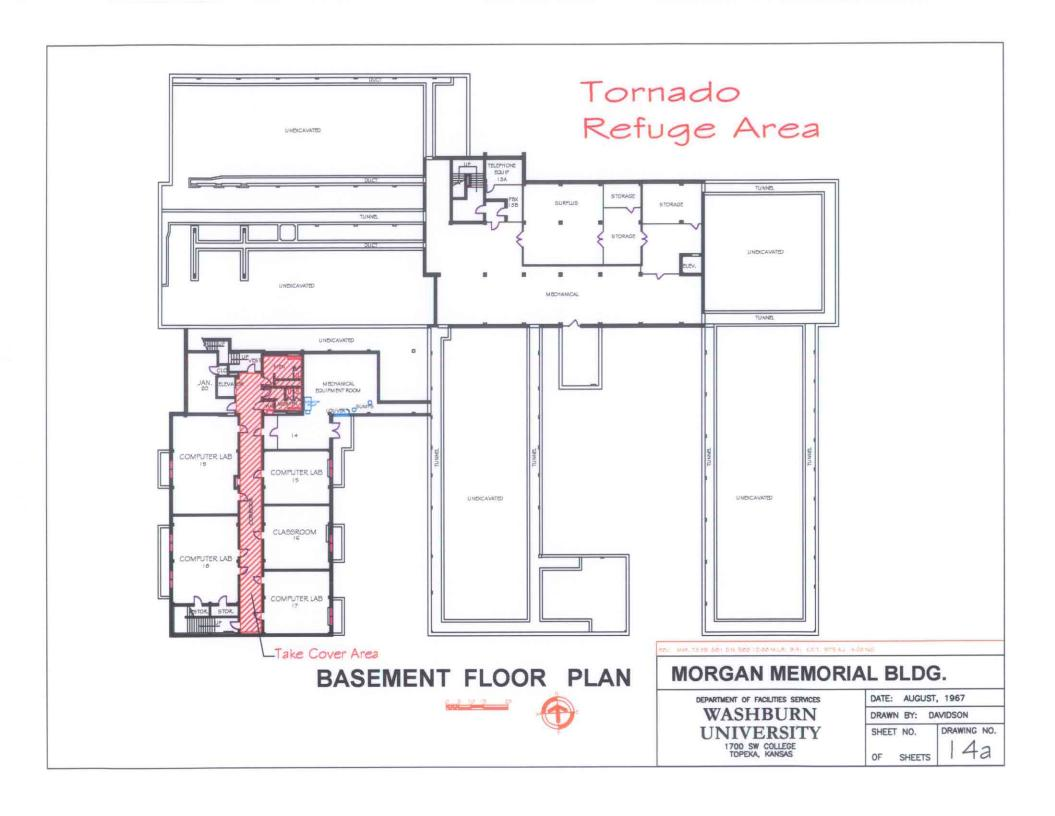
TOPEKA, KANSAS

DATE: NOVEMBER, 2002

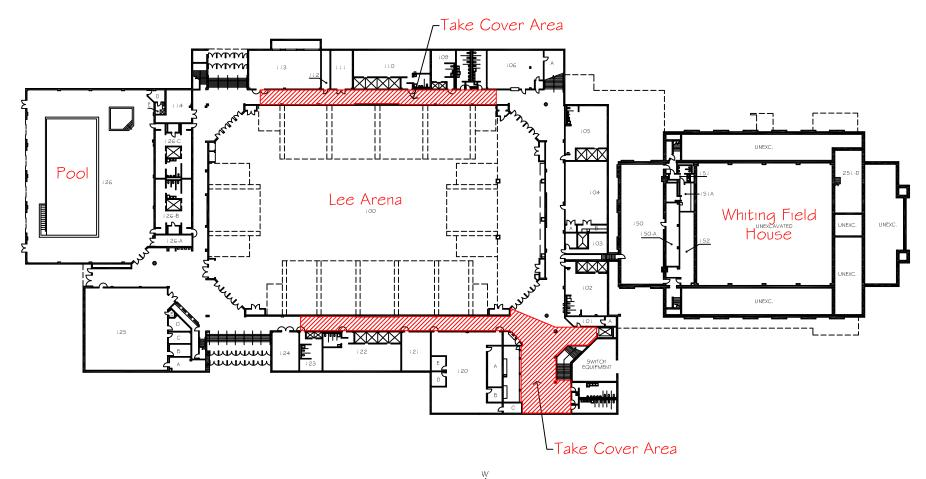
DRAWN BY: JR

DRAWING NO. SHEET NO.

SHEETS



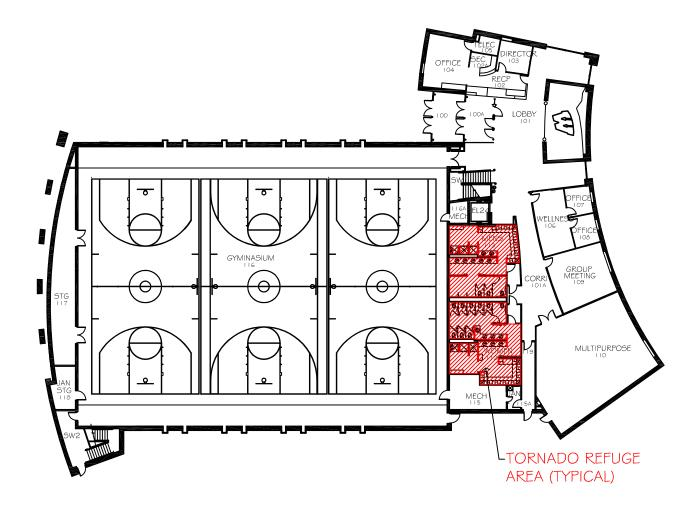
Tornado Refuge Area







TORNADO REFUGE PLAN



FIRST FLOOR PLAN





STUDENT REC CENTER

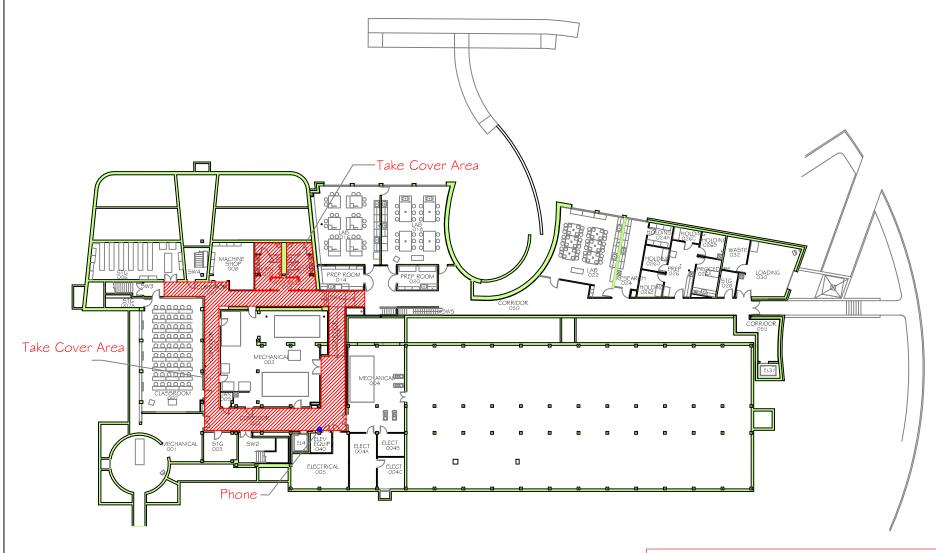
DEPARTMENT OF FACILITIES SERVICES **WASHBURN** 1746 SW DUROW DRIVE TOPEKA, KANSAS

DATE:	JUNE	, 2004
DRAWN	BY:	NJG

DRAWING NO. SHEET NO.

SHEETS

Tornado Refuge Area



BASEMENT FLOOR PLAN



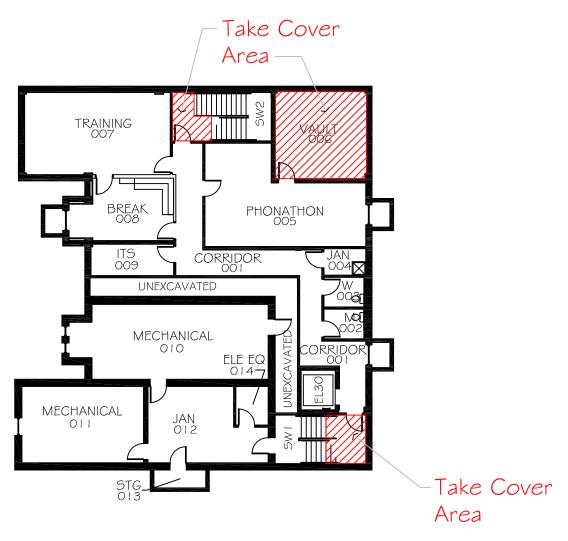
STOFFER SCIENCE HALL

WASHBURN
UNIVERSITY
1601 SW 18TH STREET

TOPEKA, KANSAS

DATE: JULY, 2007	BUILDING NO.
DRAWN BY: NJG	16
LOCATION CODE	PAGE NO.
ST	69

Tornado Refuge Area



BASEMENT FLOOR PLAN





WASHBURN ENDOWMENT

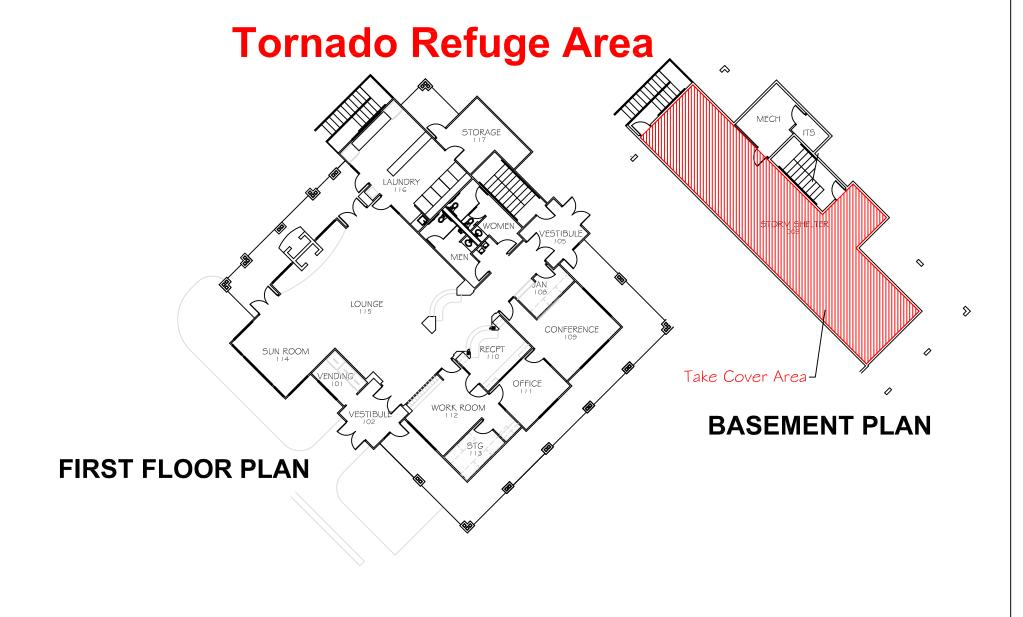
DEPARTMENT OF FACILITIES SERVICES **WASHBURN** 1729 SW MAC VICAR

TOPEKA, KANSAS

RAWN BY: NJG	
LOCATION CODE	P
MV	-

AGE NO.

DATE: NOVEMBER 2005 | BUILDING NO.







COMMONS BUILDING

WASHBURN
UNIVERSITY
2001 SW JEWELL

DATE:	JUNE	, 2	004	
DRAWN	BY:	ŊJ	IG	
SHEET	NO.		DRAWING	NC
			20	16